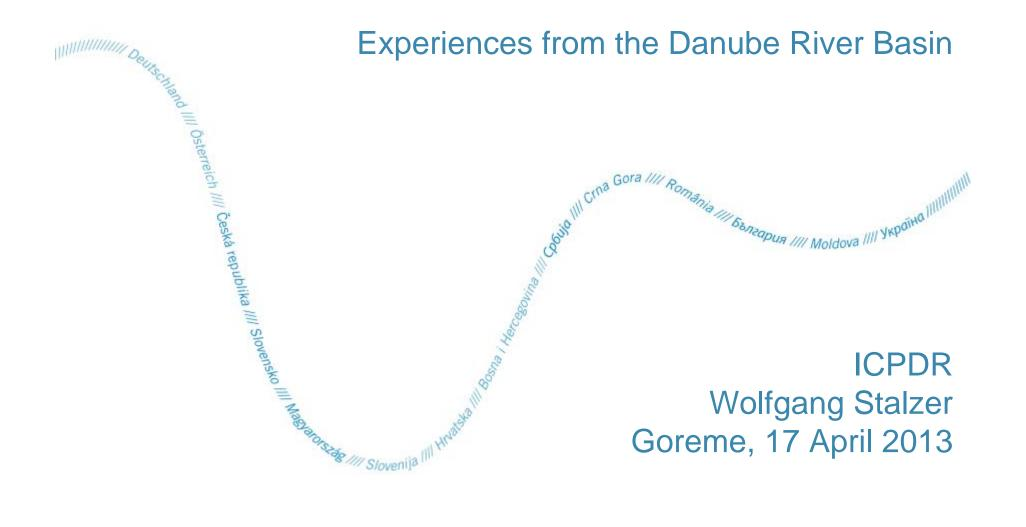
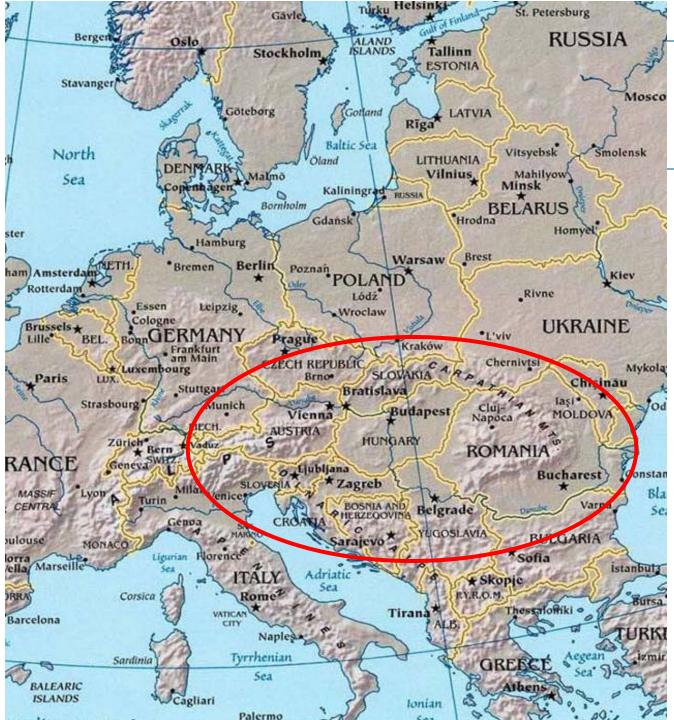
# International Cooperation in Water Management







~9% Europe•81 M inhabitants

•19 Countries

Most international River Basin in the World



# From Black Forest to Black Sea















#### Human activities damaged the Danube



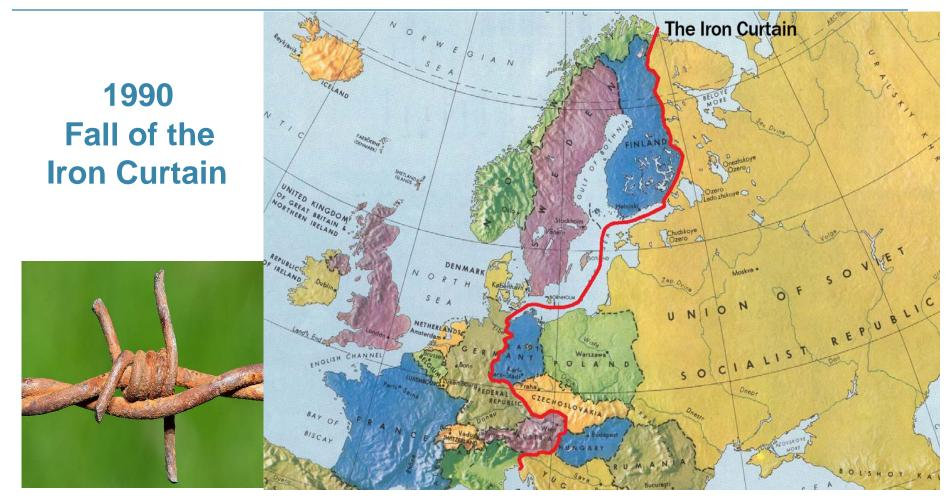








#### Political Background 1945 – 1990 Consequences for the International Danube River Basin Management



#### Danube River Protection Convention



#### 29 June 1994, Sofia (Bulgaria)



ICPDR coordinates implementation of EU Water Framework Directive & EU Floods Directive

# **Contracting Parties**











Serbia



Montenegro



Romania



Bulgaria



Rep. of Moldova



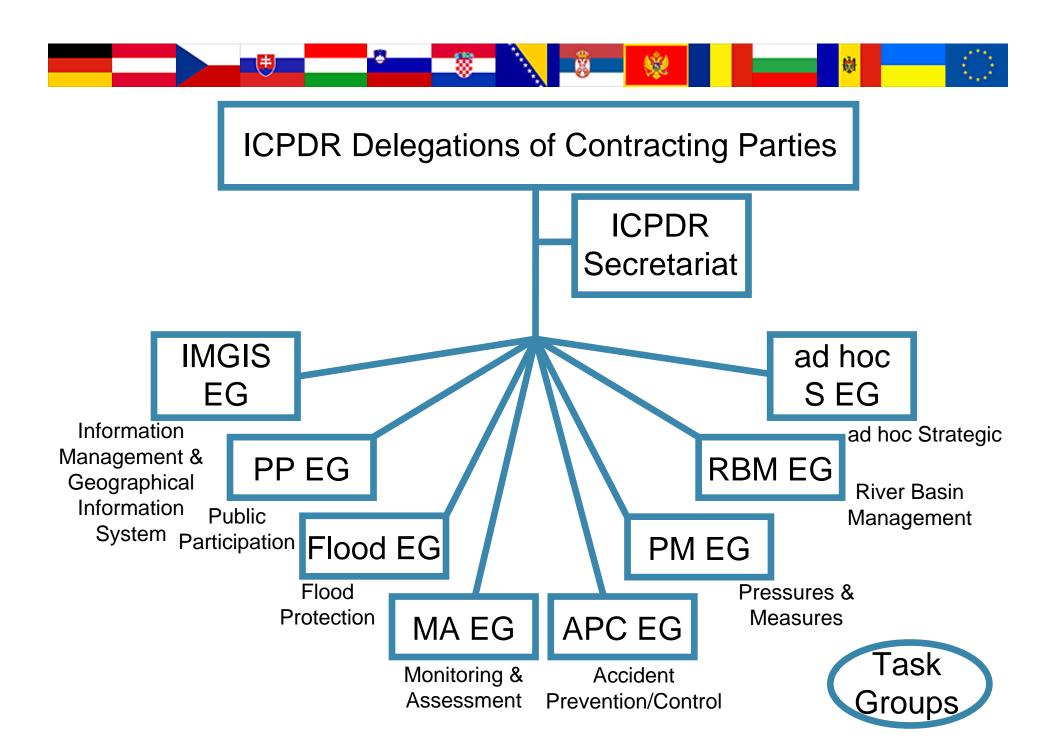
Ukraine



**European Union** 

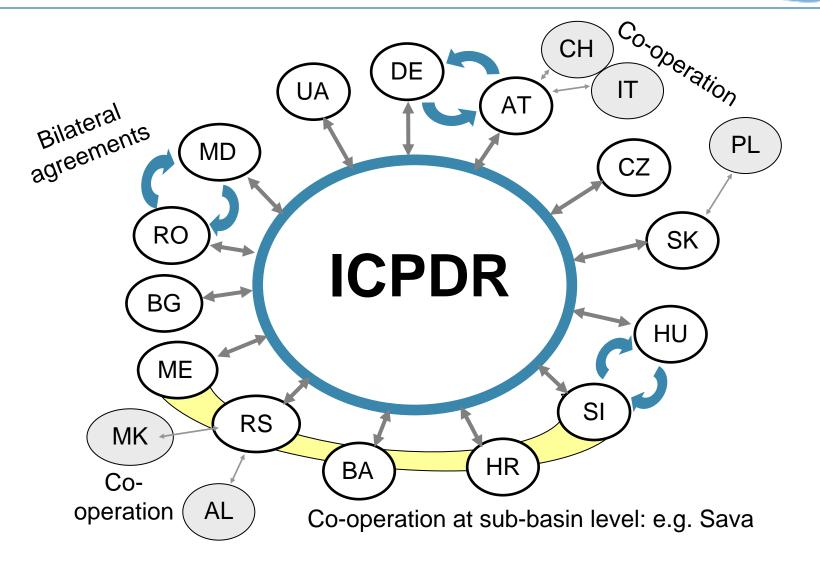
#### **Stakeholder Involvement:** 22 Observers



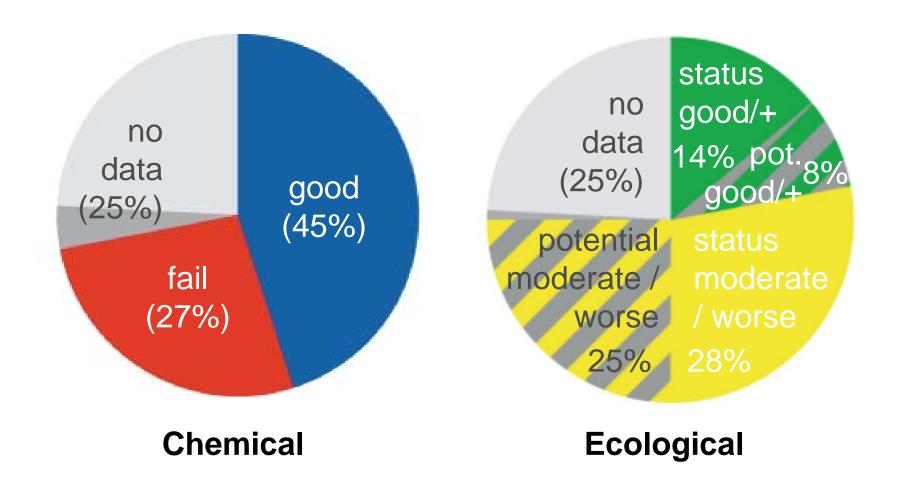


#### **Coordination Mechanisms**





#### **Condition of Danube** & its Tributaries



#### Significant Water Management Issues







Nutrient Pollution





Hydromorphological Alterations

### Danube River Basin Management Plan



Danube River Basin Dis	trict	icpdr	iksd
Management Pl	an	distant of	un thay de then
Part A – Bakin-wikle sven lev		Descreed in V	oler: E2361 edir: Fad Vecar Dec: 4Deambr/300
and the second sec			See - Barrel
E208	/ International Commission R	or the Phelection of She Danu	te filer i veskiptrog

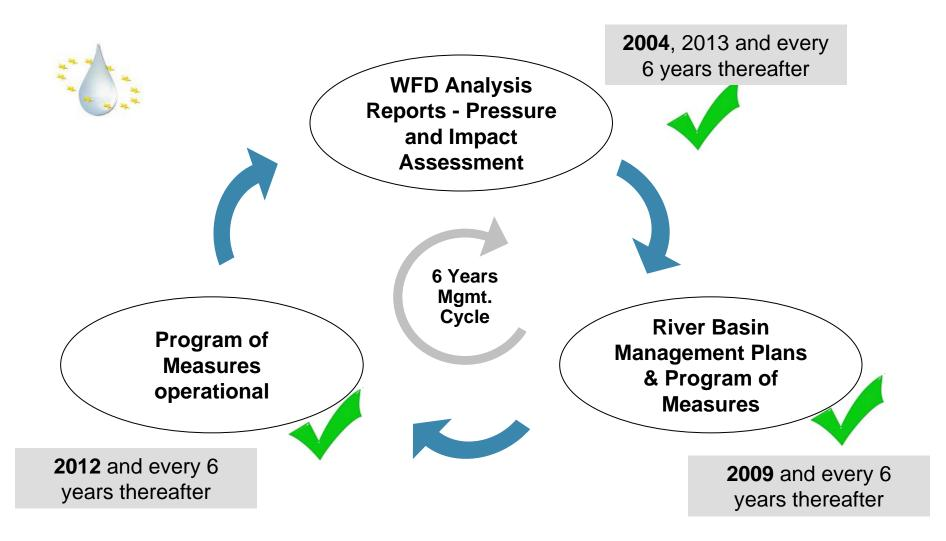
#### **Reflects/Includes**

- Water status of the DRB waters
- Joint Programme of Measures

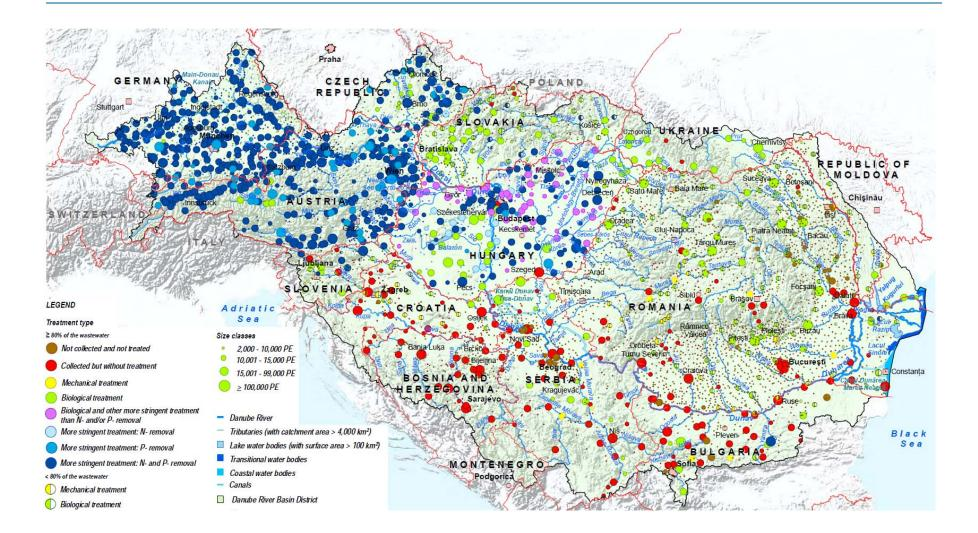
#### **Enables**

- Conclusions on funding
- Evaluation of measure implementation

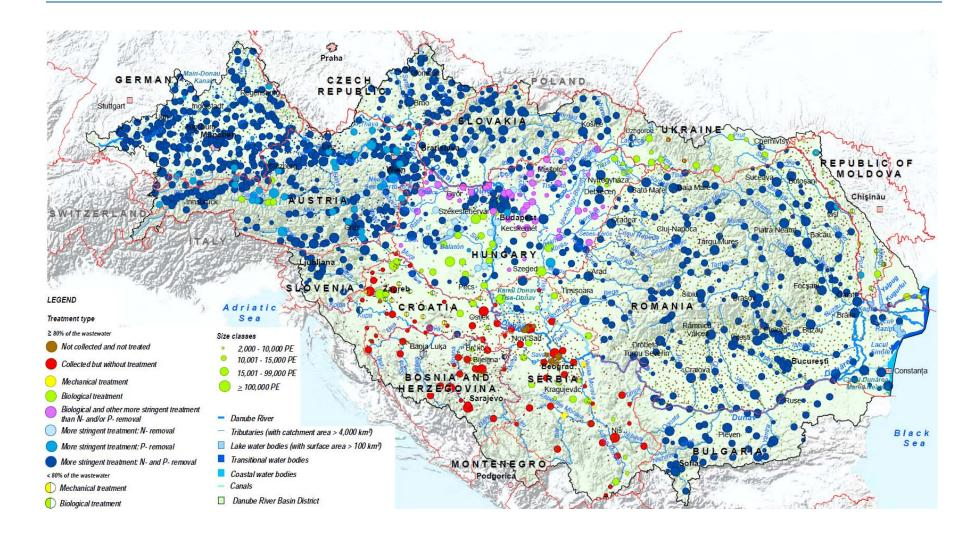




#### **Urban Wastewater Treatment Plants - 2005**




#### **Urban Wastewater Treatment Plants - 2015**



iepdr iksd

# Interim Report on JPM Implementation





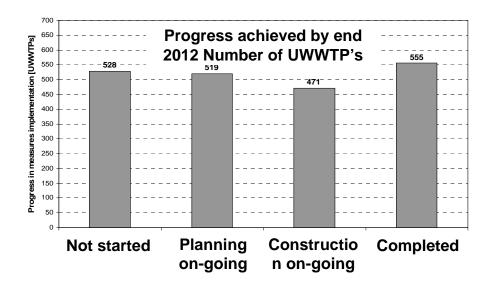
- Provides information on progress by end 2012 in implementing the JPM:
  - Measures already implemented
  - Currently under implementation
  - To be implemented by 2015
- Based on JPM structure and content of 1<sup>st</sup> DRBM Plan from 2009
- "Lighthouse projects" included as practical examples for measures

# Examples: Organic pollution



- Implementation of UWWT Directive and development of wastewater infrastructure - key measure to reduce organic pollution
- ~ 32 Mio. PE planned to be reduced by 2015
- ~ 7 Mio. PE reduced by 2012 (approx. 22%)





# Examples: Nutrient pollution



- Strong inter-linkages between sources of nutrient and organic emissions (i.e. urban and industrial); in addition:
- Implementation of the EU Nitrates Directive
  - Establishment of **Nitrates Action Programmes** wide range of measures (limits for fertiliser application, prohibition periods, etc.)
  - Different approaches in place: Designation of **Nitrates Vulnerable Zones** (CZ, HU, RO, SK, BG) or application of **Whole Territory Approach** (AT, DE, SI)
  - Similar efforts taken by non EU Member States
- Introduction of phosphate-free detergents

## **Examples: Hazardous substances pollution**




- Insufficient information in 2009 DRBM Plan
- Efforts taken to **improve knowledge base**:
  - Contribution for the development of the "Technical guidance on the preparation of an inventory of emissions, discharges and losses of priority and priority hazardous substances" (EU Drafting Group on Priority Substances)
  - Danube case study under development
- Inter-linkages with relevant EU Directives (i.e. UWWTD and the IPPC Directive)
- Measures to prevent and control accidental pollution

## **Examples: Hydromorphological alterations**

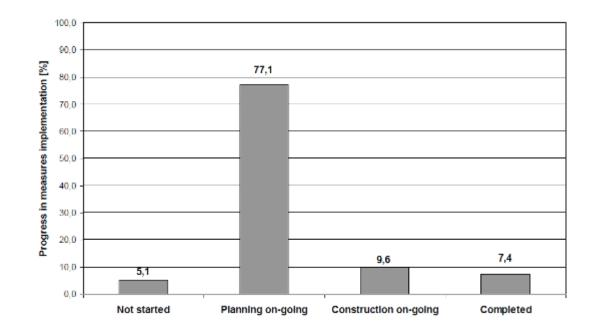







#### **River & Habitat Continuity**

Measures on river and habitat continuity interruptions							
Number of measured by	Implementation status by end 2012 (reference to measures as agreed on national level)						
Indicated in the 1 <sup>st</sup> DRBM Plan	Updated information as agreed on national level	Not started	Planning on- going	Construction on-going	Completed		
108	136	5.1%	77.1%	9.6%	7.4%		



### **Examples:** Other issues







Sediment quality and quantity

ICPDR Strategy on Adaptation to Climate Change (adopted 2012) Invasive Alien Species



### **Joint Danube Survey**



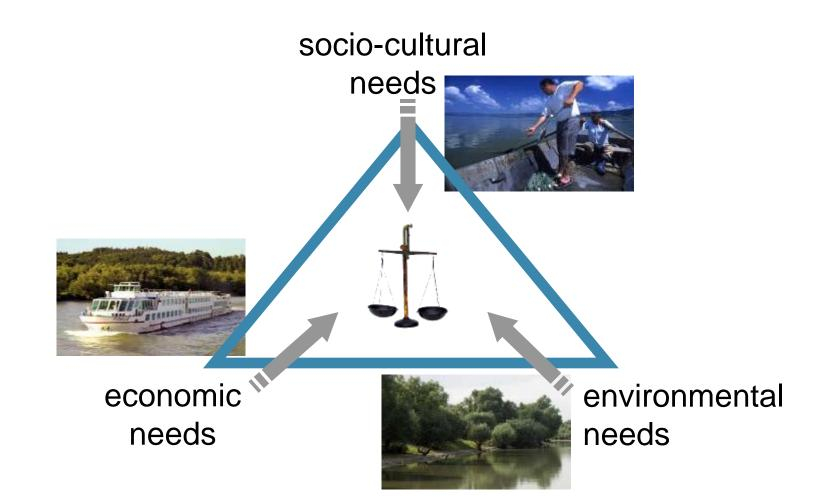






## **Balancing of interests**





# Areas of inter-sectoral work



Navigation



**Climate Adaptation** 



Agriculture



Hydropower

### Thank you!





Danuba Bacis + ICPDH + Issues + Activities & Projects + Publications +



Fublic Participation Schedule WED & EED

Vienna, 13 Dec. 2012. According in 0th, 14 of the Wear Hammork Directine, public participation in drafting River Basin Management Plans needs to be ensured. The KEPOR new provide a blue print for Public Participation activities for the development of the 2nd Darache Rover Sevin Management Plan (2nd Directive) until 2015 and the Darabe Nove Basin Plaud Risk Management Plan (15 (RMP)).

#### mars information





2013 JIN International Year on Water Coopension Jaanchool

Pans, 11 Feb 2015. In December 2010, the United Notions (Ceneral Accentibly declared 2013 as the United Nations Internetional Year of Water Cooperation, A UNESCO- organised conterence new maticed the nititual Jourch of this year of calibration.

#### more information



#### Welcome to the ICPDR website!

and a



We hope that this website inspires, you to learn more about ensummerial issues affecting the Dambe Power Basin and how the ICPDR works towards ensuring a sustainable development of the world's most international river basin.

Ms., Limina Salkičević-Dizdarević ICPDR President 2013

Danube Watch Magazine

#### Further information: www.icpdr.org