











Om River Action Plan

Sergey KOSTAREV

CEENBO

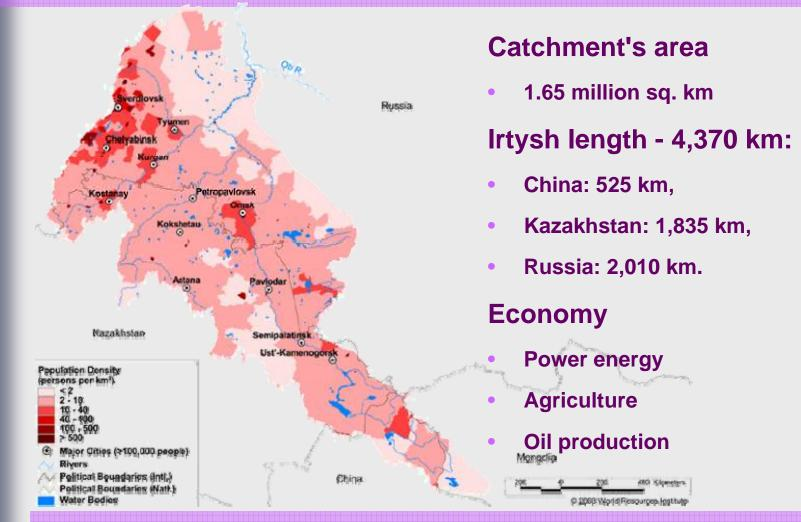
Irtysh River Steering Committee

Omsk Law Institute, Russia



7th WORLD GENERAL ASSEMBLY INBO / DEBRECEN, HUNGARY, 7-9 JUNE 2007

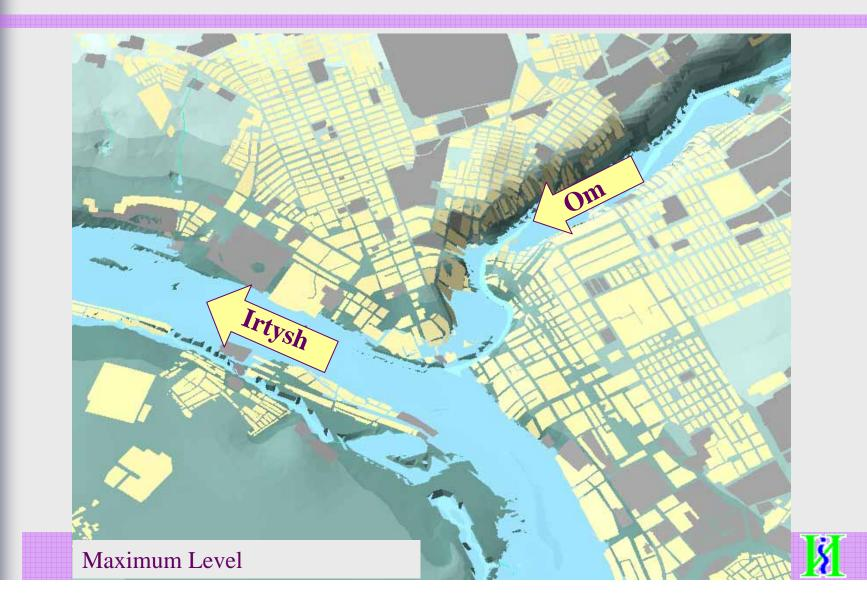
Irtysh River Basin



national

- X

Rivers in Omsk



Flood in Omsk (1928)



X

Om River mouth in Omsk



Om River

Overview

- Om = quiet (translated from Turkic)
- Large tributary of the Irtysh river
 - Length: more than 1,090 km
 - Catchment's area: 52,400 km²
- River valley
 - very winding and not branchy
 - 0,25-18 km wide
- Banks steep and bluffs







Om River in Omsk

• Om in Omsk

- Omsk named as city at Om River
- Historical and architectural centre
- Place for recreation







Om River in Omsk

Polluting sources in Omsk city

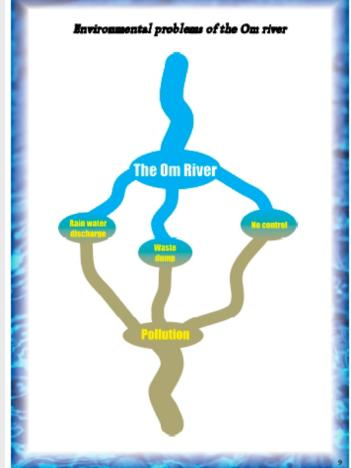
- Waste discharge points
 - Total 44
 - Under control 12
- Illegal household waste tips 20



• Main problem – pollutions:

- Rain water discharge
- Waste dumps
- No control





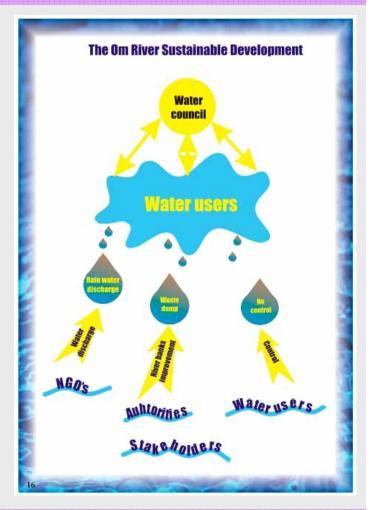


Main policies

- Liquidation of illegal dumps
- Limiting of industrial and rain water discharge
- Establishing River Council

Actors

- Local authorities
- Water users
- Public (NGO and citizens)





Public participation

- People in our city does not motivated for this
- It is necessary drive public
- Improve inter stakeholder interactions







Public partnership actions

- Meetings and round tables
- Banks cleaning campaign
- Thematic performances and competitions







Lessons learned

International good practice is useful for development

- International Network organization (INBO, CEE NBO) decrease management risks
- increase attractive for key participants.

Public participation

- It is absolutely necessary for effective management
- Public partnership is a first stage for involved people

• Partnership (till Water Council) should include:

- Local authorities (governmental and municipal)
- Non-governmental organizations
- Key water users



Thank you for your attention ! www.ecomsk.ru